

**OWNERSHIP BOUNDARY** 

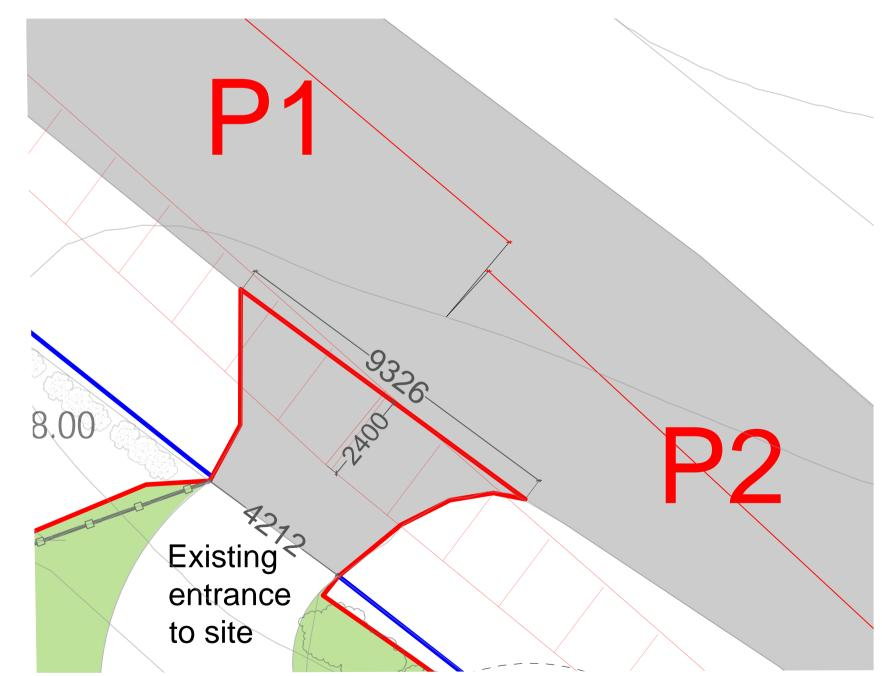
SITE BOUNDARY



P1 - Visibility of access road facing Northwest.




P2 - Visibility of access road facing Southeast.



Detailed view of entrance. Scale 1:100

scale bar in metres



## **GIAmpitect**

W: WWW.GLAMPITECT.CO.UK

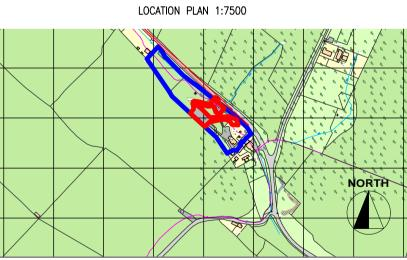
E: CONTACT@GLAMPITECT.CO.UK T: 0131 202 9002

KEY TO SYMBOLS

VISIBILITY SPLAY

Amended visibility splay per council request. Rev By Description

**Revision Description** 



Project:
Proposed Glamping Site For Gemma Waghorn
5 Ellerbeck Barns, Egremont Road, Egremont Cumbria CA222UA

Drawing Title:
VISIBILITY SPLAY

Drawing Number: 210825-01-07

Revision: 11-10-21 1:500 @ A1 Drawn By:

CAD Dwg File: Checked By:

Full Planning Application A