

## RED LINE BOUNDARY

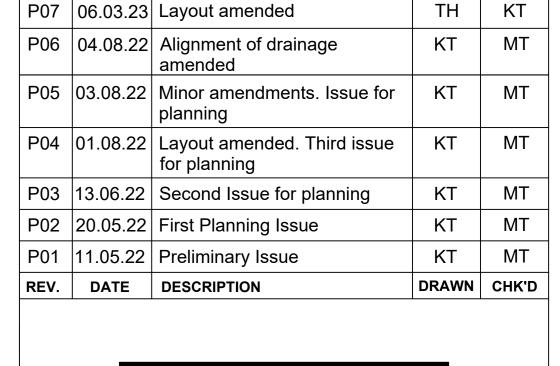
## Soft Works

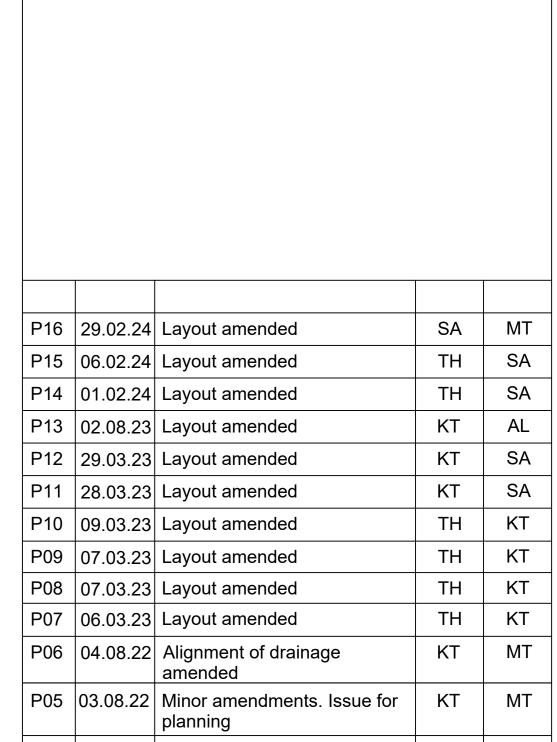
SOIL WORK	S
	EXISTING TREES To be retained
	<b>TREE PLANTING TO OPEN PUBLIC SPACES</b> Refer to planting schedule for further information
<b>(</b>	<b>TREE PLANTING TO RESIDENTIAL PROPERTIES</b> Refer to planting schedule for further information
	MULTISTEM TREE PLANTING TO RESIDENTIAL PROPERTIES AND LINEAR PARK Refer to planting schedule for further information
	HEDGEROW PLANTING Refer to planting schedule for further information
	PLANTING MIX TO RESIDENTIAL PROPERTIES - TYPE 1 Refer to planting schedule for further information, section <i>Coastal Ornamental M</i>
	PLANTING MIX TO RESIDENTIAL PROPERTIES - TYPE 2 Refer to planting schedule for further information, section <i>Coastal Structural Mix</i>
	<b>STREET PLANTING MIX</b> Refer to planting schedule for further information, section <i>Coastal Road Mix</i>
	WOODLAND PLANTING MIX Refer to planting schedule for further information, section <i>Coastal Native Shrub Mix</i>
	HERBACEOUS PERENNIAL & GRASS PLANTING MIX Refer to planting schedule for further information, section <i>Coastal</i> Herbaceous & Grass Mix
	<b>NATIVE TREE AND SHRUB PLANTING MIX</b> Refer to planting schedule for further information, section <i>Native Tree</i> and Shrub Planting Mix
54400000000000000000000000000000000000	<b>SUDS PLANTING MIX</b> Refer to planting schedule for further information, section <i>Coastal Rain</i> <i>Garden Planting Mix</i>
	TURF GRASS
	AMENITY GRASS
Ψ Ψ Ψ Ψ Ψ Ϋ	<b>MEADOW PLANTING</b> Refer to planting schedule for further information, section <i>Meadow Mix</i>
	<b>WET MEADOW</b> Refer to planting schedule for further information, section <i>Wet Meadow Mix</i>
	<b>BULB MIX PLANTING</b> Refer to planting schedule for further information, section <i>Bulb Mix</i>
	<b>MARGINAL PLANTING</b> Refer to planting schedule for further information, section <i>Marginals Mix</i>
210	SUDS POND WITH WETLAND PLANTING Refer to planting schedule for further information, section <i>Wetland Mix</i>
	PEBBLES To Architect specification




	<b>T:</b> +44	(0) 161 312	3131					
	weareu	rbangree	n.co.uk					
Client:		Sto Hon						
Project: Edgehill Park, Phase 4								
Title:	Arr	Gen angen		Plan				
lssue:		Plan	ning					
Drawn:	кт	Checked:	МТ	Approved: ME				
Project:	UG1415	Scale @ A0:	1:500	Date: 07/03/2022				
Dwg No: U	G_1415_LAI	Revision: P16						

		•							
DATE	DESCRIPTION					DRA			
	1					-			
	U	R	В	Α	Ν				
	U	R	D	A					
	G	R	Ε	Ε	Ν				
	<b>U</b>	n							
_	_								
<b>A</b> :	Ground Floor, The Tower,								
	Deva City Office Park, Trinity Way,								
	Manchester M3 7BF								







Do not scale this drawing (printed or electronic version).

This drawing is copyright and is for use on this site only. This drawing should be read in conjunction with all relevant consultants drawings and specialist subcontractors / supply chain drawings and specifications.

Responsibility for the reproduction of this drawing in paper form, or issued in electronic format, lies with the recipient to check that all information has been replicated in full and is correct when compared to the original paper or electronic image.

All works to be carried out in accordance with the latest British Standards / Codes of Practice unless specifically directed otherwise in the specification.

Graphical representations of equipment on this drawing have been co-ordinated, but are approximations only. Please refer to the specifications and / or details for actual sizes and / or specific contractor construction information.

Contractors must check all dimensions from site

Notes:-