PHOTOS ATTACHED LAND TO SOUTH OF WHINNAH COTTAGES LAMPLUGH CA14 4SB

SHEET 1

-

ø


These photos show the adjoining site and buildings, not owned by the appellant, which are in a state of disrepair and decay and equally have an impact on the landscape.


SHEET 2

A view of the shipping containers within the site.

SHEET 3

Views of the site and containers taken from outside the site showing the minimal impact they have on the immediate landscape and environment.






1

2

the con Vaines 1 stated in the site

. .



View of Sile from hi ghuray outside you sit

Closer view of containers fram highway outlide the

Site