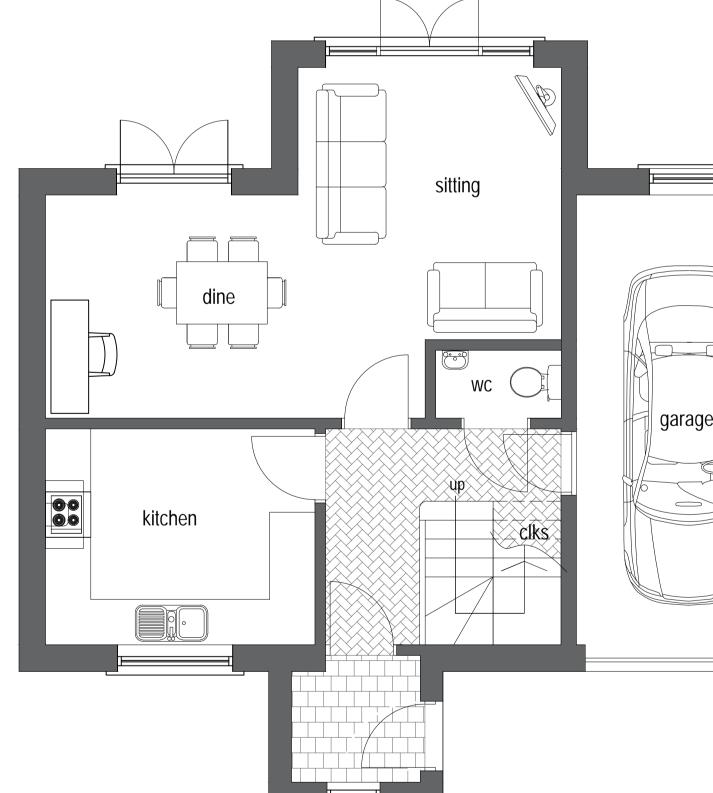
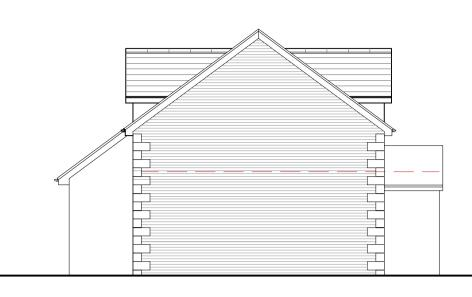
## PLOT 4

## GROUND FLOOR

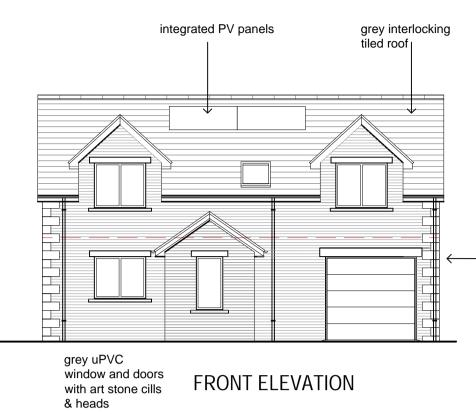


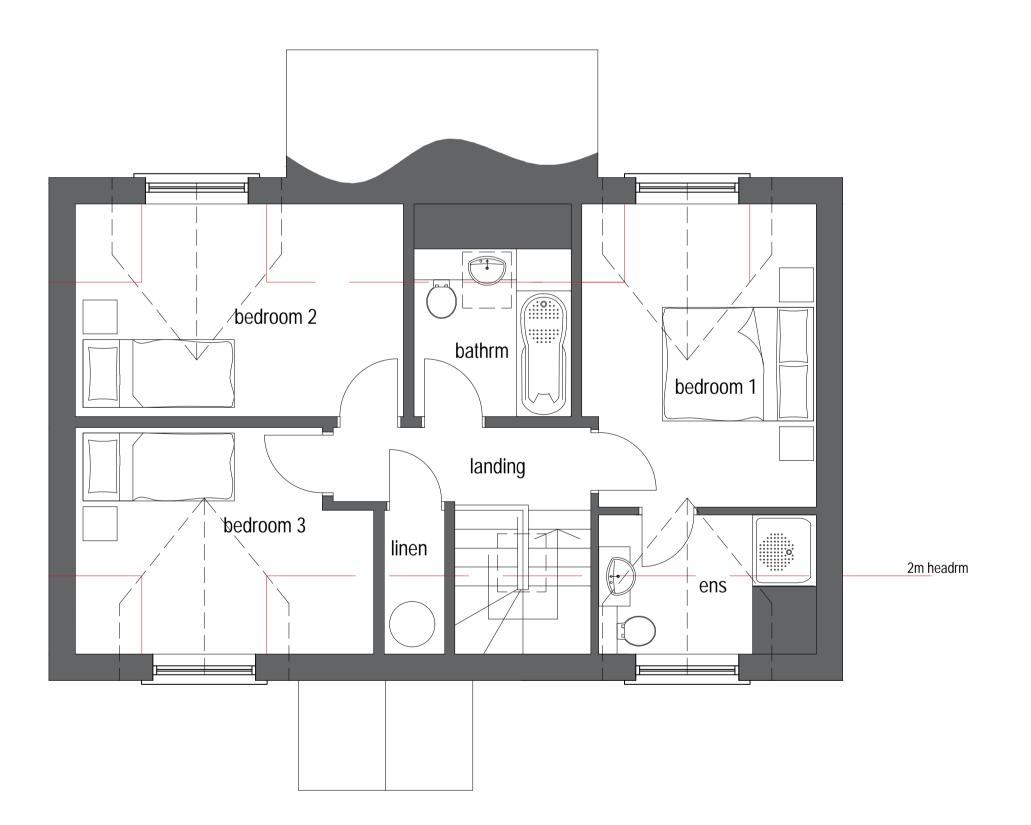
REAR ELEVATION





END ELEVATION





FIRST FLOOR







A R C H I T E C T U R A L S E R V I C E S

## PROPOSED HOUSING DEVELOPMENT LAND OFF ARLECDON PARKS ROAD PLOT 4

SCALE:	DATE:	DRAWN:	NUMBER:
1:100 & 1:50 @ A1	Nov.'23	mc	23.07 - 05