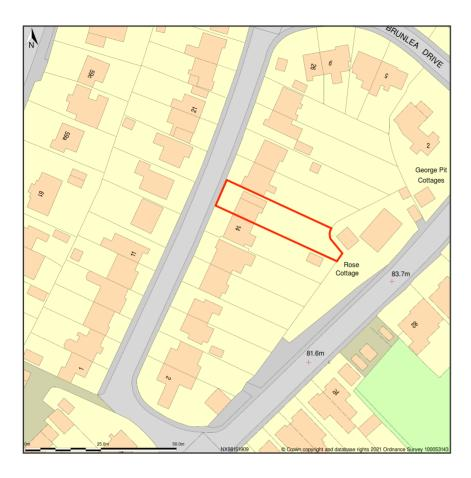




#### AS EXISTING LOCATION PLAN

## 16, Coronation Drive, Whitehaven, Cumbria, CA28 6JN



Site Plan shows area bounded by: 298086.09, 519021.5 298227.51, 519162.92 (at a scale of 1:1250), OSGridRef: NX98151909. The representation of a road, track or path is no evidence of a right of way. The representation of features as lines is no evidence of a property boundary.

Produced on 30th May 2021 from the Ordnance Survey National Geographic Database and incorporating surveyed revision available at this date. Reproduction in whole or part is prohibited without the prior permission of Ordnance Survey. © Crown copyright 2021. Supplied by www.buyaplan.co.uk a licensed Ordnance Survey partner (100053143). Unique plan reference: #00637295-734909

Ordnance Survey and the OS Symbol are registered trademarks of Ordnance Survey, the national mapping agency of Great Britain. Buy A Plan logo, pdf design and the www.buyaplan.co.uk website are Copyright © Pass Inc Ltd 2021





# AS EXISTING BLOCK PLAN 16, Coronation Drive, Whitehaven, Cumbria, CA28 6JN



Block Plan shows area bounded by: 298117.44, 519037.91 298207.44, 519127.91 (at a scale of 1:500), OSGridRef: NX98161908. The representation of a road, track or path is no evidence of a right of way. The representation of features as lines is no evidence of a property boundary.

Produced on 30th May 2021 from the Ordnance Survey National Geographic Database and incorporating surveyed revision available at this date. Reproduction in whole or part is prohibited without the prior permission of Ordnance Survey. © Crown copyright 2021. Supplied by www.buyaplan.co.uk a licensed Ordnance Survey partner (100053143). Unique plan reference: #00637296-C282AC

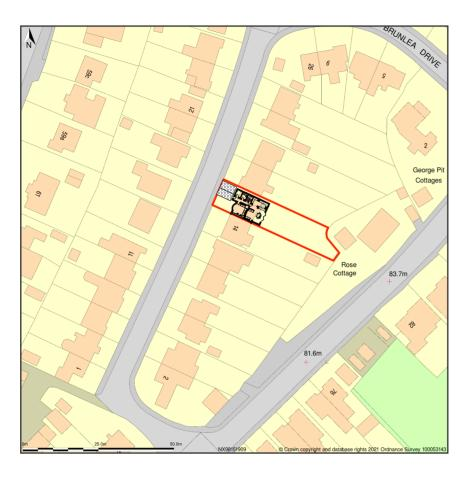
Ordnance Survey and the OS Symbol are registered trademarks of Ordnance Survey, the national mapping agency of Great Britain. Buy A Plan logo, pdf design and the www.buyaplan.co.uk website are Copyright © Pass Inc Ltd 2021





#### AS PROPOSED LOCATION PLAN

## 16, Coronation Drive, Whitehaven, Cumbria, CA28 6JN



Site Plan shows area bounded by: 298086.09, 519021.5 298227.51, 519162.92 (at a scale of 1:1250), OSGridRef: NX98151909. The representation of a road, track or path is no evidence of a right of way. The representation of features as lines is no evidence of a property boundary.

Produced on 30th May 2021 from the Ordnance Survey National Geographic Database and incorporating surveyed revision available at this date. Reproduction in whole or part is prohibited without the prior permission of Ordnance Survey. © Crown copyright 2021. Supplied by www.buyaplan.co.uk a licensed Ordnance Survey partner (100053143). Unique plan reference: #00637295-734909

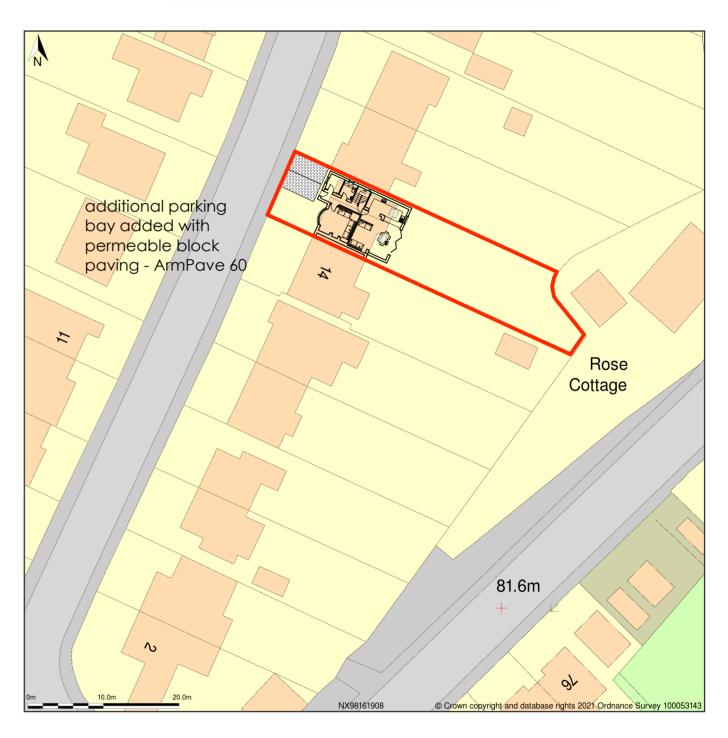
Ordnance Survey and the OS Symbol are registered trademarks of Ordnance Survey, the national mapping agency of Great Britain. Buy A Plan logo, pdf design and the www.buyaplan.co.uk website are Copyright @ Pass Inc Ltd 2021





## AS PROPOSED BLOCK PLAN

## 16, Coronation Drive, Whitehaven, Cumbria, CA28 6JN



Block Plan shows area bounded by: 298117.44, 519037.91 298207.44, 519127.91 (at a scale of 1:500), OSGridRef: NX98161908. The representation of a road, track or path is no evidence of a right o way. The representation of features as lines is no evidence of a property boundary.

Produced on 30th May 2021 from the Ordnance Survey National Geographic Database and incorporating surveyed revision available at this date. Reproduction in whole or part is prohibited without the prior permission of Ordnance Survey. © Crown copyright 2021. Supplied by www.buyaplan.co.uk a licensed Ordnance Survey partner (100053143). Unique plan reference: #00637296-C282AC

Ordnance Survey and the OS Symbol are registered trademarks of Ordnance Survey, the national mapping agency of Great Britain. Buy A Plan logo, pdf design and the www.buyaplan.co.uk website are Copyright © Pass Inc Ltd 2021